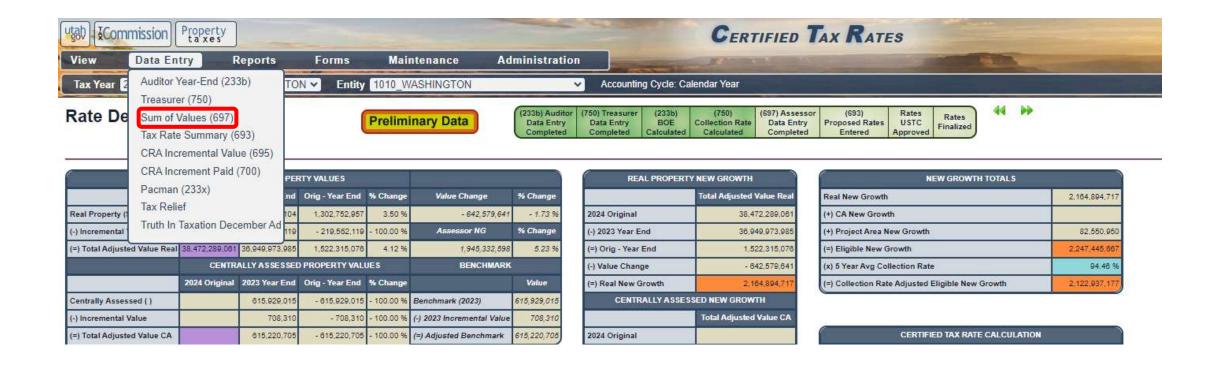
697 Report

Utah State Tax Commission

Tax Rates Group

How to Get to the 697 Data Entry Screen



697 Data Entry Screen



Understanding the 697

697 Column 3

- Column 3
 - **Real** Property Value
 - Values as of January 1st, 2024
 - Taxable property value
 - Must be input by tax area/district

Includes:

Does not include:

- Buildings & Land
 - Primary Residence
 - Secondary/Nonprimary Residence
 - Commercial/Industrial
 - FAA/Greenbelt
 - Land Only Parcels

- Centrally/State Assessed Properties
- Personal Property

(1a)	(1b)	(2)	(3) 2024 Real	(4) 2024 Centrally
Tax Area Code	Tax Area Extension	CRA Name	Original Value	Assessed Original Value
001	0000			1,613,300
002	0000			121,755
003	0000			34,214,991
003	0001			7,455,623
003	0002			232,507
004	0000			12,205,229
005	0000			5,601,283
006	0000			1,118,582
006	0001			11,055
007	0000			1,230,672
800	0000			113,651,258
800	0001			119,299,086
009	0000			3,335,080
010	0000			1,628,630
011	0000			2,622,912
011	0001			3,118,973
012	0000			1,581,655
013	0000			2,397
013	0001			24,196,975
015	0000			33,822,782
015	0001			
015	0003			126,766,982
015	0004			371,512
			0	628,900,357

697 Column 4

Column 4

- Tax Commission will upload these numbers
 - Will not include rail car value
- Please verify that these numbers match county records
- These numbers are available through Gentax—they were uploaded last night

(1a) Tax Area Code	(1b) Tax Area Extension	(2) CRA Name	CRA		(4) 2024 Centrally Assessed Original Value	
001	0000	Namo		Original Value	1,613,300	
002	0000		\equiv		121,755	
003	0000				34,214,991	
003	0001				7,455,623	
003	0002				232,507	
004	0000				12,205,229	
005	0000				5,601,283	
006	0000				1,118,582	
006	0001				11,055	
007	0000				1,230,872	
800	0000				113,651,258	
800	0001				119,299,088	
009	0000				3,335,080	
010	0000				1,628,630	
011	0000				2,622,912	
011	0001				3,118,973	
012	0000				1,581,655	
013	0000				2,397	
013	0001				24,196,975	
015	0000				33,822,782	
015	0001					
015	0003				126,766,982	
015	0004				371,512	
				0	628,900,357	

697 Columns 5-8

- Column 8
 - Sum of Columns 5-7
 - Column 5
 - Reappraisal
 - Column 6
 - Factoring
 - Column 7
 - Real Property Legal Adjustment/Court Order

(5) 2024 Reappraisal	(6) 2024 Factoring	(7) 2024 Real Leg Adj or Court Order	(8) 2024 Total Value Change (5+6+7)
			0
			0
			0
			0
			0
			0
			0
			0
			0
			0
			0
			0
			0
			0
			0
			0
			0
			0
			0
			0
			0
			0
0	0	0	0

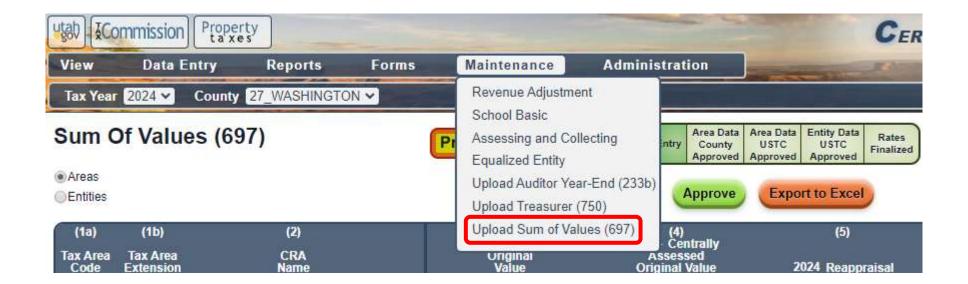
697 Columns 9-11

- Column 9
 - Assessor Calculated New Growth
 - Real property value by Tax Area/District
- Columns 10 & 11
 - FOR UTAH COUNTY & SALT LAKE COUNTY ONLY
 - Semiconductor Value

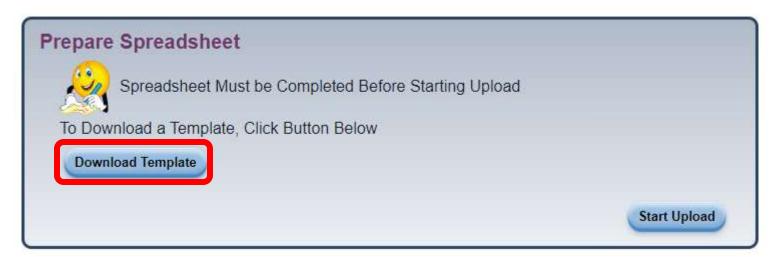
(9) Assessor New Growth	(10) 2023 Year End SCME Value	(11) 2022 Year End SCME Value
	0	
	0	
	0	
	0	
	0	
	0	
	0	
	0	
	0	
	0	
	0	
	0	
	0	
	0	
	0	
	0	
	0	
	0	
	0	
	0	
	0	
	0	
	0	
0		0

Uploading 697 Values

Upload 697 Values



Upload Landing Page

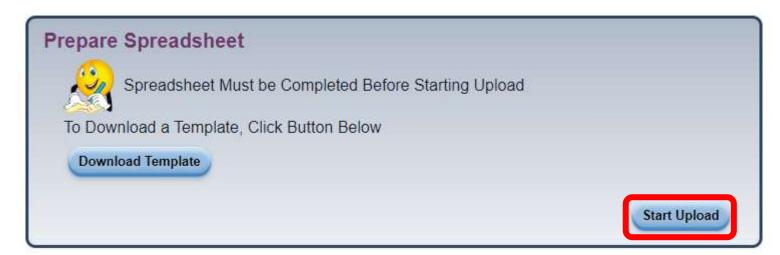


В	С	D	E	F	G	Н	1
County Num	Tax Area	Tax Area Extension	2024 Original Real Value	2024 Reappraisal	2024 Factoring	2024 Real Court Ordered	2024 New Growth
27		0000					
27	002	0000					
27	003	0000					
27		0001					
27		0002					
27	004	0000					
27	_	0000					
27	006	0000					
27		0001					
27	007	0000					
27		0000					
27		0001					
27	000						

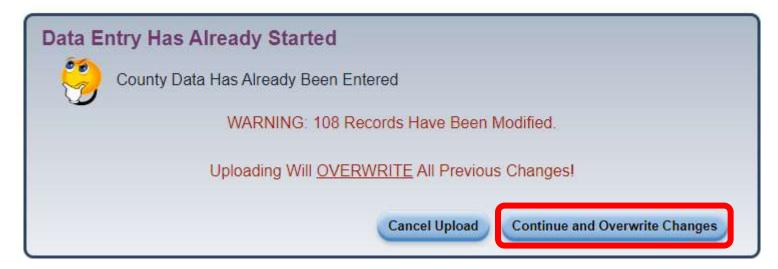
697 Spreadsheet

- Same information as the 697 Manual entry
 - Auto-calculated columns have been removed
 - Column 4
 - Centrally Assessed Values
 - Column 8
 - Total Value Change

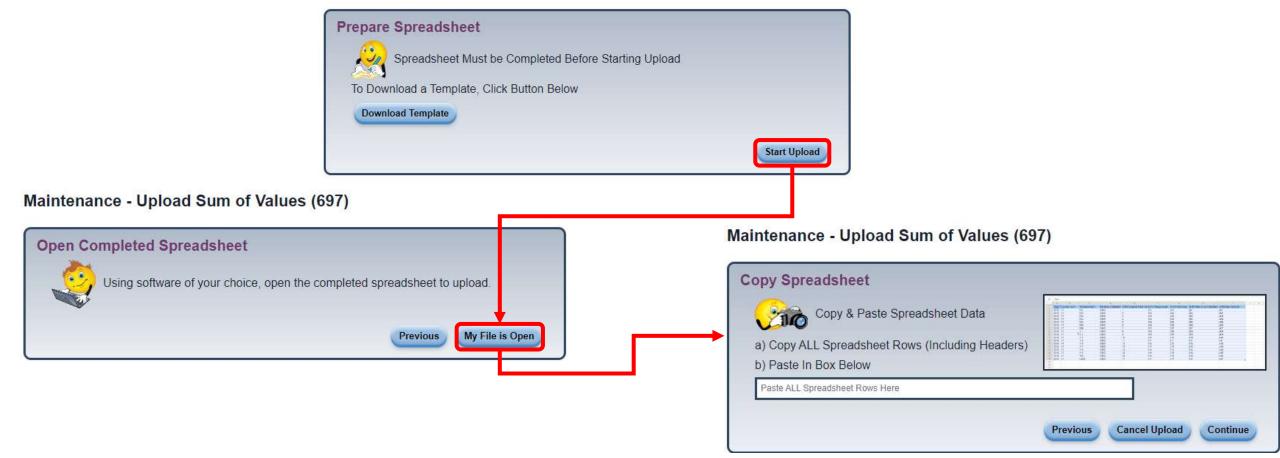
Upload Landing Page



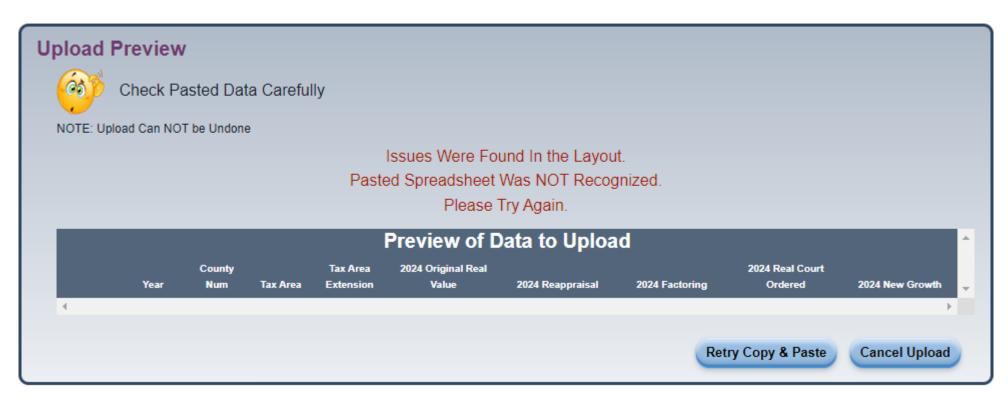
Verify 697 Value Upload



Start 697 Values Upload

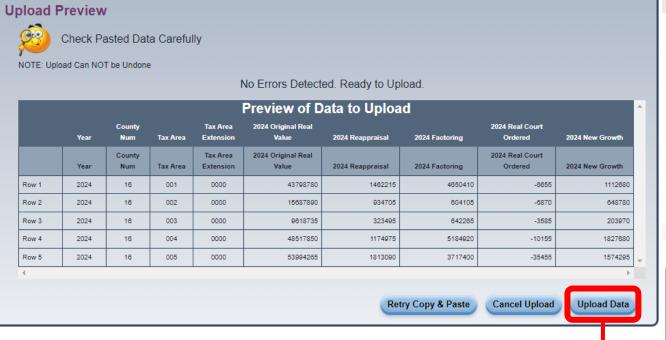


Failed Upload



Successful Upload

Maintenance - Upload Sum of Values (697)





Verifying 697 Values



Entities Values

Questions? Contact Us!

Jared Rezendes

(385) 499-0553 jrezendes@utah.gov



Sam Thornock

(385)377-2309 samuelthornock@utah.gov

Matt Hurst

(385) 377-9408 matthewhurst@utah.gov

Jen Hansen (801) 297-3636 jjhansen@utah.gov